## **New Features of HYCOM**

Alan J. Wallcraft
Naval Research Laboratory

15th Layered Ocean Model Workshop

June 2, 2009

## **HYCOM 2.2 (I)**

- Maintain all features of HYCOM 2.1
  - Orthogonal curvilinear grids
  - Can emulate Z or Sigma or Sigma-Z models
    - It is "Arbitrary Lagrangian-Eulerian", see:
       Adcroft and Hallberg, O. Modelling 11 224-233.
  - Explicit support for 1-D and 2-D domains
  - KPP or Kraus-Turner or Mellor-Yamada 2.5 or Price-Weller-Pinkel
  - Rivers as bogused surface precipitation
  - Multiple tracers
  - Off-line one-way nesting
  - Scalability via OpenMP or MPI or both
    - Bit-for-bit multi-cpu reproducibility
- Special halo exchange for tripole global grid
  - Arctic dipole patch on standard Mercator globe
  - Logically rectangular domain
    - Two halves of top edge "fold" together
    - V-velocity changes sign across the fold

## **HYCOM 2.2 (IIa)**

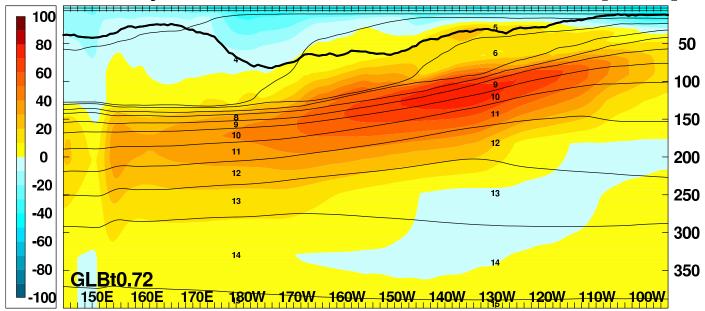
- Alternative LeapFrog barotropic time splitting
  - Provided by SHOM
  - Twice as expensive as standard scheme
    - Still a small fraction of total run time
  - Significantly more stable
  - May allow 2x longer baroclinic time step
- Alternative scalar advection techniques
  - Provided by Mohamed Iskandarani
  - Donor Cell, FCT (2nd and 4th order), MPDATA
  - FCT2 replaces MPDATA as standard scheme
- Mixed layer changes
  - GISS mixed layer model
    - Provided by Armando Howard
  - KPP bottom boundary layer
    - Provided by George Halliwell
  - KPP tuning

#### **HYCOM 2.2 (IIb)**

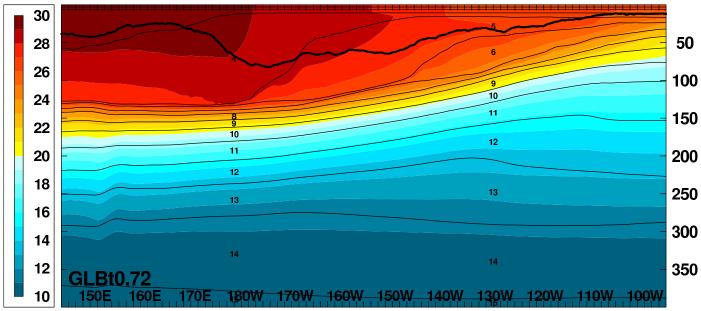
- Initial vertical coordinate changes
  - Must always use PCM for isopycnal layers
  - Vertical remapping used PLM for fixed coordinate layers
  - Thin deep iso-pycnal layers
  - Stability from locally referenced potential density
  - Spatially varying layer target densities
    - Different isopycnal layers in semi-enclosed seas
- Recent vertical coordinate changes
  - hybrlx only active below "fixed coordinate" surface layers
  - Major re-write of HYBGEN by George Halliwell and Alan Wallcraft
    - Must always use PCM for isopycnal layers
    - Vertical remapping uses PLM or PPM or WENO-like PPM (Laurent Debreu) for fixed and non-isopycnal coordinate layers
    - More layers are identified as non-isopycnal
    - Updated logic for two layers (one too dense, other too light)

# ANNUAL MEAN EQUATORIAL PACIFIC GLBt0.72 HYCOM VERSION 2.2.03

## u-velocity zonal sec. 0.00n mean: 4.004- 5.004 [06.0H]

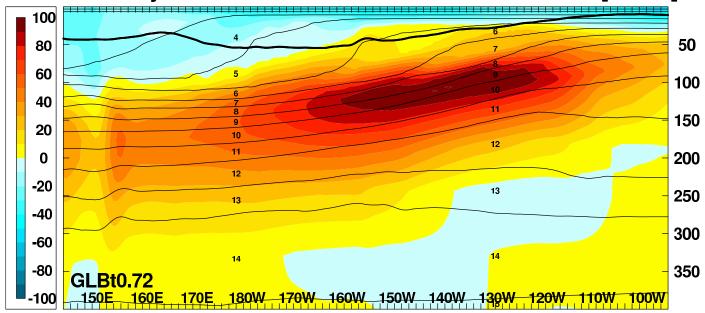


## temperature zonal sec. 0.00n mean: 4.004- 5.004 [06.0H]

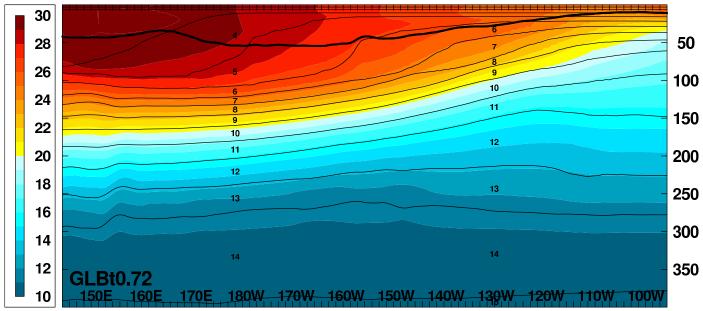


# ANNUAL MEAN EQUATORIAL PACIFIC GLBt0.72 HYCOM VERSION 2.2.18

## u-velocity zonal sec. 0.00n mean: 4.004- 5.004 [22.3H]



## temperature zonal sec. 0.00n mean: 4.004- 5.004 [22.3H]



#### **HYCOM 2.2 (IIc)**

- Equation of state that is quadratic in salinity
  - HYCOM must "invert" the equation of state
    - tofsig(r,s) and sofsig(r,t)
  - Traditional version is cubic in T and linear in S
    - Finding the root of a cubic is expensive, but exact
    - Linear in S is not accurate at low salinity
  - Optional version is cubic in T and quadratic in S
    - Coefficients provided by Shan Sun
    - More accurate at low salinity
      - · Rivers, Black Sea, Caspian Sea
    - Not much more expensive
- Pade equation of state
  - $\circ$  Optional Pade version:  $P_{22}/Q_{11}$ 
    - $\diamond P_{22}$  is quadratic in T and S
    - $\diamond Q_{11}$  is linear in T and S
  - Developed at NCEP
    - Only Sigma0 at present
  - More accurate at low salinity

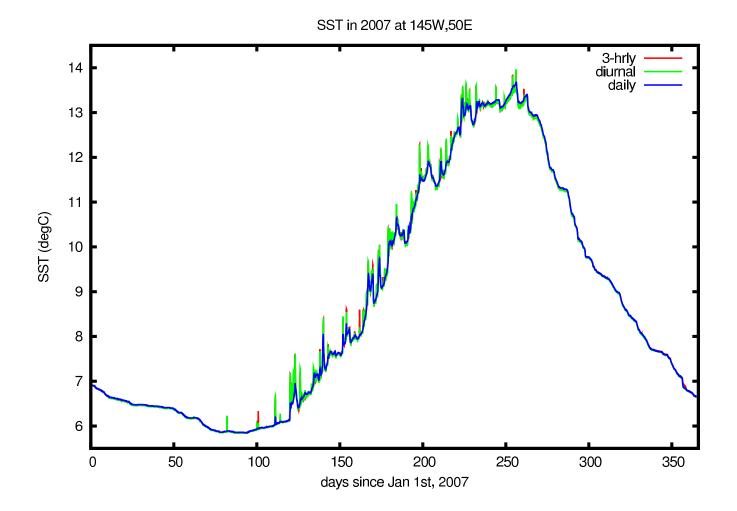
## **HYCOM 2.2 (IId)**

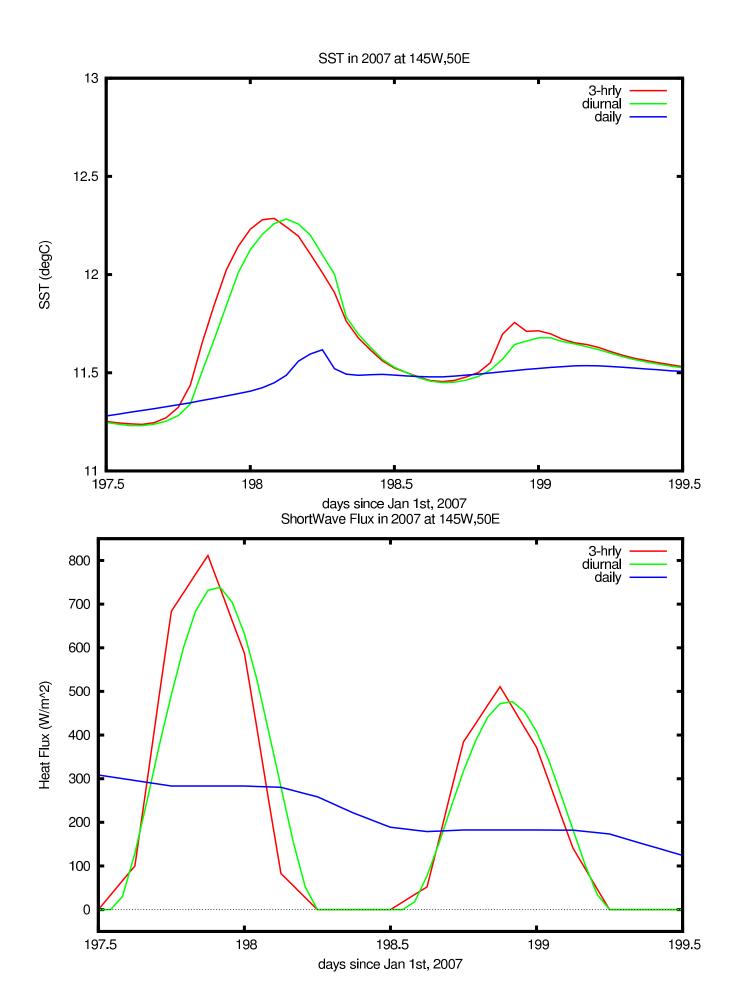
- Improved thermobaricity
  - Use exact formula for the thermobaricity
    - ⋄ Eqn. 3 from Sun et al. 1999
  - No single reference state is appropriate for the global ocean
    - Hallberg, Ocean Modelling, 8, 279-300
  - Use a linear combination of pressure gradients from two out of three reference states
    - ♦ Atlantic (3°C, 35.0 psu)
    - ♦ Arctic/Antarctic (0°C, 34.5 psu)
    - ♦ Mediterranean (13°C, 38.5 psu)
  - o Most locations use just one reference state
    - Linear combinations allow smooth transition between states
      - · Do this in shallow water if possible
  - In deep water, constrain the T&S used for thermobaricity to be close to the reference state

#### **HYCOM 2.2 (IIIa)**

- Atmospheric forcing changes
  - Option to input ustar fields
    - Best option for monthly forcing
    - Otherwise calculated from wind stress or speed
  - Can relax to observed SST fields
  - Improved COARE 3.0 bulk exchange coefficients
  - Black-body correction to longwave flux
  - $\circ$  Climatological heat flux offset,  $\overline{Q}_c$   $Q = (Q_{sw} Q_{lw}) + (Q_l + Q_s) + \overline{Q}_c$ 
    - $\diamond \overline{Q}_c$  is constant in time
      - $\cdot$  Typically based on the model's climatological SST error, times (say) -45  $Wm^{-2}/^{\circ}C$
  - Analytic diurnal heat flux cycle
    - $\diamond$  Need hourly  $Q_{sw}$  for good cycle
      - Have 3 or 6 hourly (snapshots or averages)
    - $\diamond$  Input daily-running average  $Q_{sw}$
    - Apply multiplicative correction:
      - clear-sky\_now / clear-sky\_daily-average

# 1-D HYCOM at OCEAN STATION PAPA NOGAPS FORCING





## **HYCOM 2.2 (IIIb)**

- Improved support for rivers
  - Still bogused surface precipitation
  - High frequency inter-annual river flow allowed
    - Add it to atmospheric precip, off-line
    - Instead of monthly climatology,
       or in-addition to it (flow anomalies)
  - Better control of low salinity profiles
  - Option for mass (vs salinity) flux
  - Equation of state that is quadratic in salinity
- Tidal forcing
  - Provided by NCEP
  - Body forcing and open boundary forcing
  - Boundary forcing currently for "Flather" ports
    - v2.3: Extend it to Browning-Kreiss nesting
  - Body forcing for 8 largest components
  - SAL treated as a fraction of non-steric SSH
  - Tidal drag based on bottom roughness
    - Applied to near-bottom tidal velocity
      - Use a lagged 25-hour average as the non-tidal velocity

## **HYCOM 2.2 (IIIc)**

- New diagnostics within HYCOM
  - Time-averaged fields (in archive files)
    - Identical to off-line mean archives
    - Daily 25-hour average for tides
    - No in-line capability to capture variability
    - Instantaneous archives still available
  - Sub-region archive files
    - ♦ Example: hourly 3-D from Global 1/12°
      - · 3-4 small regions only
    - One file per involved MPI task (entire tile)
    - Reconstruct standard regional archive files off-line
    - Instantaneous archives still available
  - Synthetic instrumentation
    - Provided by George Halliwell
    - 3-D particle tracking
    - surface and constant depth drifters
    - isopycnic drifters
    - fixed instruments and moorings

## **HYCOM 2.2 (IIId)**

- I/O optimizations
  - Typically, all I/O is from a single MPI task
  - I/O can be a bottleneck when running on many processors
    - ♦ MPI-2 I/O option
      - Do I/O from 1st MPI task in each row of tiles
    - Faster code for "endian" conversion
      - · HYCOM files are always big-endian
      - · Intel and AMD are little-endian
      - Do the conversion in parallel
  - Sub-region archive files
    - One file per involved MPI task
    - Can be much faster than writing a full archive
  - Remove density from restart and archive files
    - Less I/O, smaller files
    - Must track which equation of state is used

#### **HYCOM 2.2 AND SEA ICE**

- Finer control over energy loan ice model
  - Melting point can be linear in salinity
  - Set ice minimum and maximum thickness
  - Set ice vertical temperature gradient
    - $\diamond$  Or get ice surface temperature from  $T_a$
  - Made compatible with coupled sea-ice approach
- Two-way coupling to LANL's CICE sea ice model
  - O HYCOM exports:
    - ♦ SST, SSS, SSH
    - Surface Currents
    - Available Freeze/Melt Heat Flux
  - OCICE exports:
    - ♦ Ice Concentration
    - ♦ Ice-Ocean Stress
    - Actual Freeze/Melt Heat/Salt/Mass Flux
    - Solar Radiation at Ice Base
  - Coupling via the Earth System Modeling Framework
    - Currently for non-global domains only
    - v2.3: ESMF version 4 and global domains

#### **HYCOM 2.2 AND CCSM**

- Community Climate System Model http://www.ccsm.ucar.edu/
  - o Fully-coupled, global climate model

Sea-Ice: CICE

o Ocean: POP

- HYCOM can be used in place of POP in CCSM3
- Uses the standard HYCOM source code
- Subdirectory CCSM3 used to hold and build the CCSM3 version
  - Some source code files are specific to CCSM3
  - HYCOM ".f" files are renamed ".F" to simplify CCMS3 integration
  - Macro USE\_CCSM3 for CCSM3-specific code

## **HYCOM 2.2 (IV)**

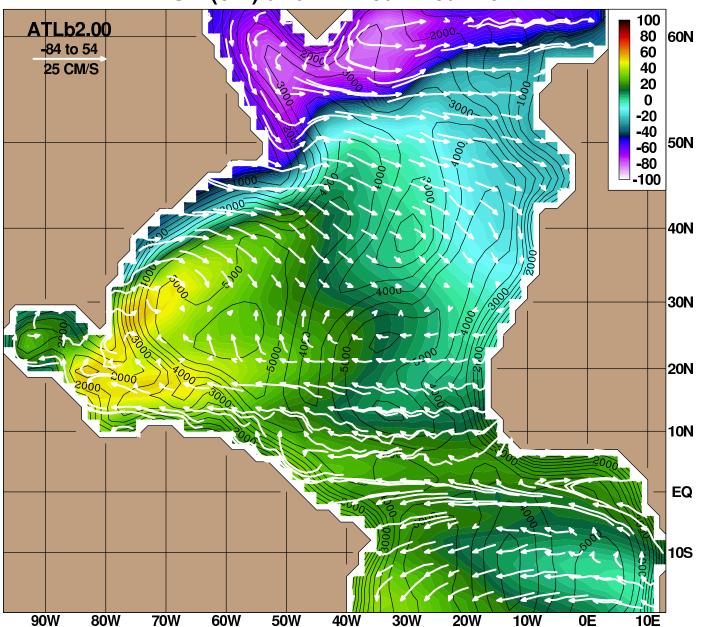
- Climatological nesting now allowed
  - Start from monthly mean outer model archive files
  - Allows nested runs longer than the outer run
    - But with less accurate boundary state
  - Probably only suitable for regional nests
- Nesting no longer requires co-located grids
  - General archive to archive horizontal interpolation (curvilinear)
- Hybrid to fixed vertical grid remapper
  - Allows fixed-coordinate nests inside hybrid coordinate outer domains
    - Output
      Output
      Output
      Description
      Output
      Description
      Description
    - ♦ HYCOM to NCOM

#### **HYCOM 2.2 (V)**

- Enhanced hycomproc and fieldproc
  - NCAR-graphics based
  - Many more color palette options
    - Can read in an arbitrary palette
  - Mark locations, and draw tracks, on plot
  - Plot diffusion coefficients and tracers (hycomproc)
  - Overlay vector and line-contours (fieldproc)
    - Vectors can optionally follow streamlines
- Added fieldcell
  - Like fieldproc, but for cell-array (vs contouring)
    - Mark locations and draw tracks
    - Overlay line-contours
  - Uses NCAR's map projections
  - Typically much faster than fieldproc, but can leave unfilled cells
  - Option to increase resolution of input (bi-linear interpolation)

## EXAMPLE OF FIELDPROC SSH, SURFACE CURRENTS, AND BATHYMETRY





## **HYCOM 2.2 (VI)**

- Diagnostic fields to netCDF and other file formats
  - Archive fields in layer space
    - On p-grid (interpolated velocity)
  - 3-D archive fields interpolated to z-space
    - ♦ On p-grid, or
    - Sampled at stations or along arbitrary tracks
  - 3-D archive fields sampled on iso-therms
  - Meridional stream-function from (mean) 3-D archive
    - In logical array space (rectilinear grids)
    - Binned to latitude bands (curvilinear grids)
  - Atmospheric forcing input fields
    - Time axis depends on ".b" file format
    - Any ".a" file with the right ".b" file structure can be converted to netCDF
  - Fields binned into lon-lat cells

#### **CANDIDATE FEATURES FOR HYCOM 2.3**

- Wind drag coefficient based on model SST
- Regional tides and Browning-Kreiss nesting
- Wetting and Drying
- Fully region-independent
  - Compile once, run on any region and any number of processors
    - Run-time memory allocation
    - Might reduce performance (fewer compiler optimizations available)
  - Needed for full ESMF compliance
- Enhanced support for ESMF
  - HYCOM+CICE on global tipole grid